### Arizona Drought Preparedness

Monitoring and Reporting Drought Workshop

March 6, 2019

Nancy Selover State Climatologist

Mark O'Malley Climate Science Program Manager

Zack Richards
Drought Coordinator











### **DROUGHT HISTORY**

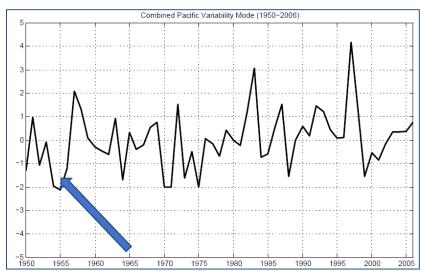
Three severe droughts in Arizona in the 20<sup>th</sup> Century



Several miles east of Phoenix, formerly cultivated land has returned to desert. A lateral, visible in the foreground, lies useless because of a lack of water. Droughts, floods, and erratic river flows would plague Salt River Valley farmers until a dam was built to tame the river and some formal organization formed to promote equitable water management, 1902. (Reclamation photograph)




Current Drought (from mid-late 1990s)



1950s Drought



### 2004 ARIZONA DROUGHT PREPAREDNESS PLAN



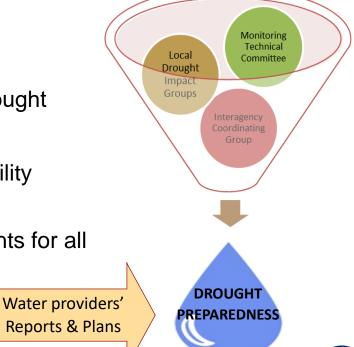
In March 2003 former Governor Napolitano issued an Executive Order to create the **Governor's Drought Task Force** to address drought impacts to Arizonans.

### **Drought Taskforce goals:**

- Establish a flexible framework to refine AZ's drought monitoring process
- Improve understanding of drought impacts
- Identify mechanisms for limiting future vulnerability

### **Drought Preparedness Plan results:**

- Water Use Reports & Drought Plan Requirements for all State's water systems
- Working committees
  - Monitoring Technical Committee
  - Interagency Coordinating Group
  - Local Drought Impact Groups





### **LOCAL DROUGHT IMPACT GROUPS (LDIGs)**

- County based local drought groups
- Provide drought monitoring info to the MTC
- Provide drought response and mitigation options at the local level.
- Identify local drought-related impacts
- Define and assess drought:
  - Severity
  - Societal impacts
  - Loss and costs
- Identify response options & needs
- Identify & facilitate efforts to mitigate impacts



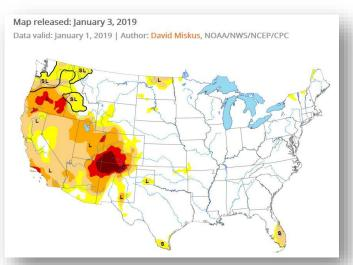
Local drought preparedness & reduced drought vulnerabilities




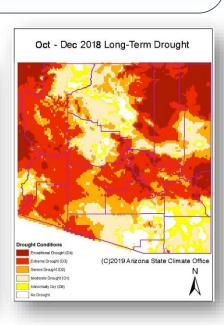


### MONITORING TECHNICAL COMMITTEE (MTC)

- Gathers and evaluates drought, climate & weather data
- Distributes information to land managers, policy-makers & public
- Comprised of weather & climate experts (State Climatologist, NWS, NOAA, NRCS, ADWR, SRP, ADEM, USGS, County Officials, ADFFM, State Universities and others)







**Weekly**U.S. Drought Monitor Input

**Monthly**Short-term Drought Status Report

**Quarterly**Long-term Drought Status Report

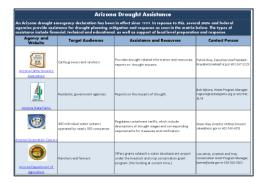


### **INTERAGENCY COORDINATING GROUP (ICG)**

- An advising body to the Governor on drought
- Comprised of state agencies, federal agencies and non-governmental organizations



- Advises the Governor of:
  - Drought status
  - Drought impacts
  - Necessary preparedness and response actions
- Identifies pre-drought mitigation options
- Identifies needs for additional resources
- Reviews the Drought Preparedness Annual Report



Arizona State Climata Office, Arizona State University	All residents of Arizona, government agencies	Provides and analyzes current weather conditions, watches, warnings and for coads.	Nancy Sel over, State Climatologist and Research Professor: sellover@assu.edu.or 400-963-4580
Arizona State Forestry,	Residents, communities and wildland areas	Manages and reduces wildfire risk; provides for est, resource stewardship in cooperation with Federal; fribal, site and local agencies, and private insulatries; reports on the impact of drought on wildland fuels.	Jeff Whitney, Arianns State Forester Jeff whitney (Pazif,gov or 682-771-1400
Arizona State Land	Arbona State Trust Land lessees	water supply for lessees of State Trust Land	John Schnoeman, Assistant Director, Natural Resources Division 602-506-2657 or Jackmeen an Dadland, gov
CAP	Residents of central and southern Arizona, elected officials and community leaders, water stalkeholder, teachers, students	Offices funding and programs in support of water education and the environment.	Crystal Thompson, Community Outreach/Public Affairs: ethompsonglosp-az.com or 623-869- 2138
CLIMAS (Climate Assessment for the Southwest) University of Arizona	Scientists, decision makers, resource users, educators, and others seeking information	Promotes participatory, Rerative research on the nature, causes, and consequences of climate change and variability in the sundhwatern United States in order to improve the region's ability to respond sufficiently and appropriately.	Michael Crimmine, Associate Professor Sol, Water and Environmental Science: primmins @ ensal arizona.edu or 528- 626-6244

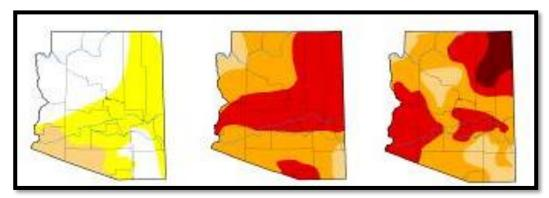
Arizona Drought Assistance Matrix

ADEQUATION Department of Environmental Quality	All residents	Requires community water systems to compile an Energyncy Response Plan based on their Energyncy Operations Plan and Vulnerability Assessment.	Noah Adams, Emergency Preparedness and Response adams noah@ardes, gov or 602-771- 4511
Arizona Department of,	Water providers and planners, all residents, water-related sectors	Coordinates drought interagency coordinating group and monitoring technical committee; disseminates drought reports, requires drought preparedness plans of community water systems; provides drought planning assistance and conservation resources.	Ruth Greathouse, Conservation and Drough Planning rgreenhouse@acwater.gov or 602-771 8608
Arizona Division of Emergency Management	Emergency management community and key government officials	Prepares and coordinates emergency services and the efforts of government agencies to reduce the impact of disasters on persons and property; website provides typs for communities, utilities and homes.	Anthony Cox, Assistant Director of Operations and Coordination: arthony cox (Seadlem a gov or 612-464- 6192
Arizona Frewisa.	Communities, families, youth, educators	Coordinates the Arizona Firewise Communities program; provides classes, presentations and inform atten on Firewise principles. To download ublications, visit: http://cals.arizona.edu/firewise/.	Carrie Dennett, State Brewise Coordinator: 602-099-0970 or CarrieDennett@acst.gov
Arizona Game & Fish	Residents, government agencies	Provides water developments/water catchments to wildlife; reports on the impacts of draught.	Ed Jahrine, Habitat Program Manager: qahrin@ugfd.gov or £02:842:3010 × 7492

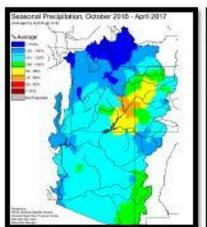


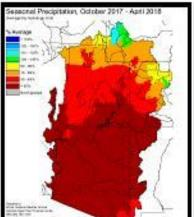
## 2018 **Arizona Drought Preparedness Annual Report** For Water Year 2018: October 1, 2017 - September 30, 2018

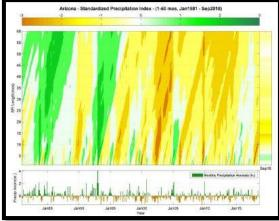
## DROUGHT PREPAREDNESS ANNUAL REPORT

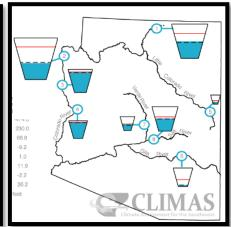


**Drought Status Changes** 









**Drought Status Summary** 

Climate & Precip. Data



### **NEW REQUIREMENTS FOR ALL WATER SYSTEMS**

**Community Water System (CWS) =** Any drinking water provider that serves water to at least 15 connections or 25 year-round residents (from RV Parks to large cities).

### **Reporting Requirements:**

- Annual Water Use Report
- 5-year System Water Plan
  - Water Supply Plan
  - Drought Preparedness Plan
  - Conservation Plan

- Apply to all CWSs
   ~200 large & ~600 small systems
- Help CWSs reduce vulnerability to drought and be prepared to respond to drought & water shortage
- Regulations established by the state legislature in 2005



# DROUGHT PLAN & PROGRAM CHALLENGES

- Decreasing LDIG participation from Arizona county representatives
- Lack of drought impact reports
- No statutory requirements for revisions or updates of Plan
- Lack of resources to:





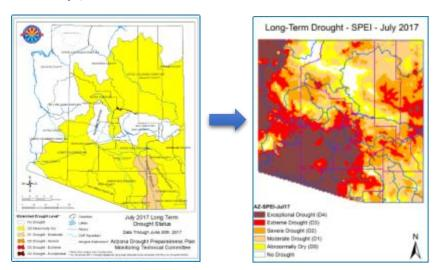
- Improve program data collection
- Increase the number of drought index wells
- Increase outreach opportunities





# DROUGHT PLAN & PROGRAM SUCCESSES

- MTC & ICG consistently active in the past 12 years
- ~ 700 community water systems have created and submitted drought and conservation plans
- Statewide drought information sought and received by growing numbers (approx. 370 email recipients)
- New Long-term drought map (from a watershed-based to a 4km grid-based map)



 New & improved Drought website (from 38 to 8 easy-tonavigate pages)

new.azwater.gov/drought



## Thank you!

### **Zack Richards**

zbrichards@azwater.gov (602) 771-8311



PROTECTING
ARIZONA'S WATER SUPPLIES
for ITS NEXT CENTURY

### **Nancy Selover**

Selover@asu.edu (480) 965-0580

### Mark O'Malley

mark.omalley@noaa.gov



